


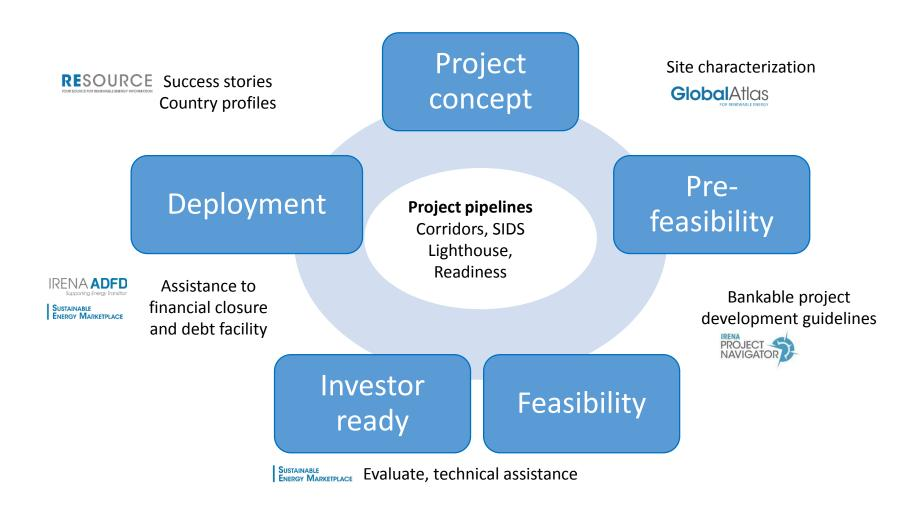


IRENA's support to build project pipelines



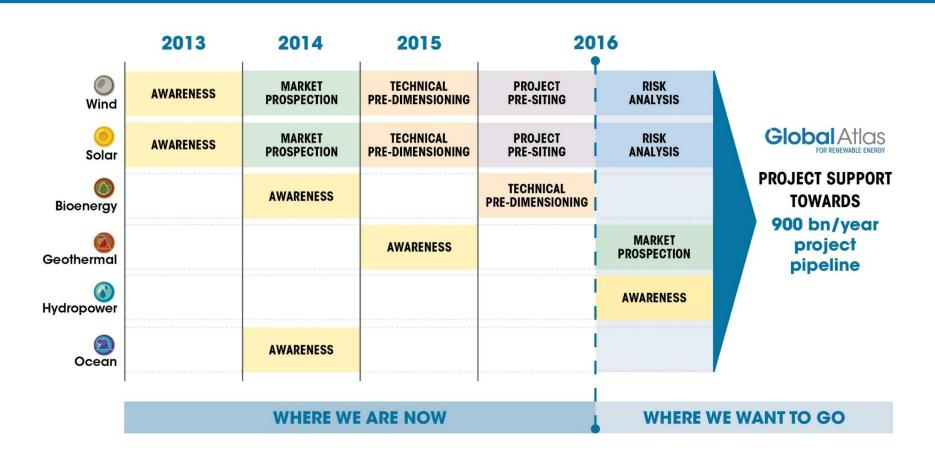
IRENA's integrated service chain International Renewable Energy Agency





Global Atlas Strategy





Global Atlas partnership

•

•=

-**(3)**4

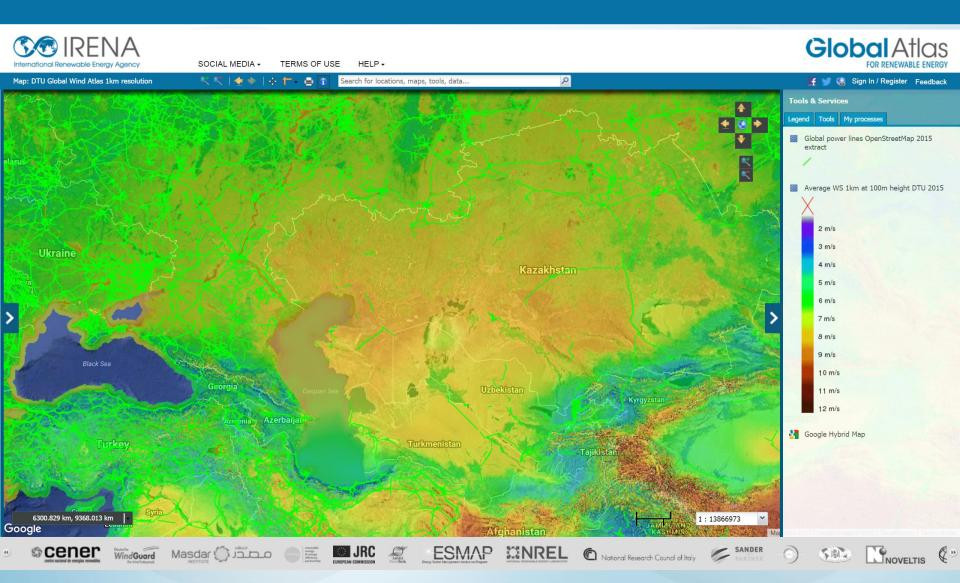




Over 2000 datasets available!

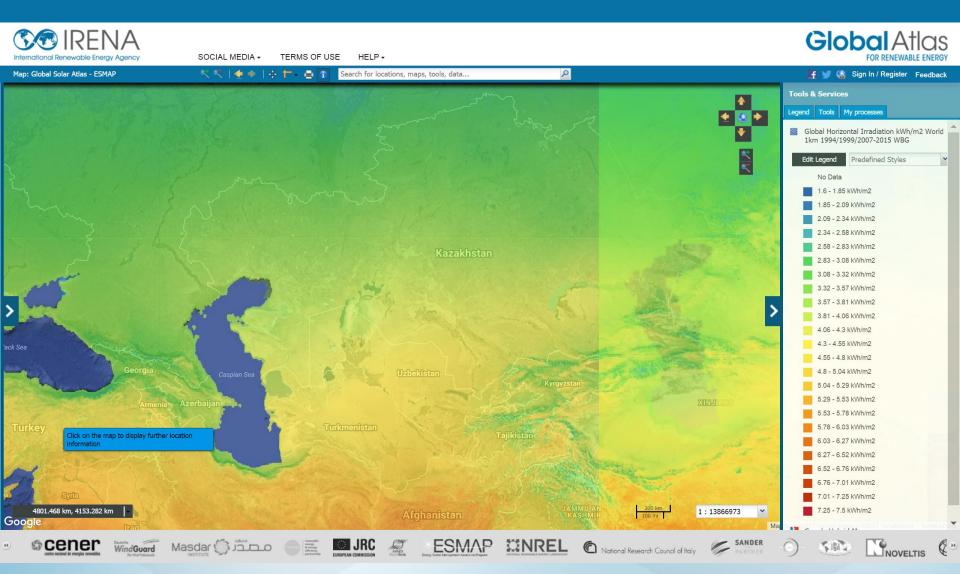
Free resource maps





Free resource maps





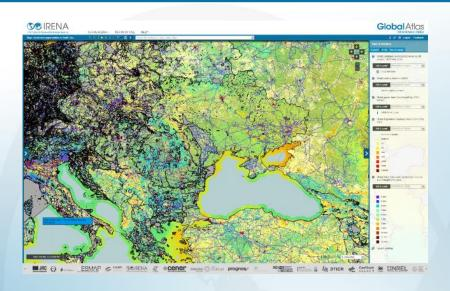
Site prospection – level 1

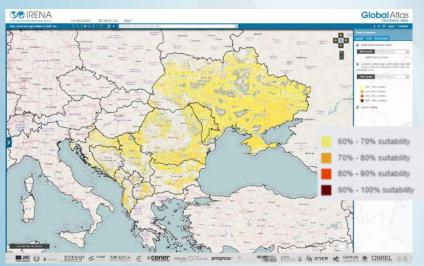




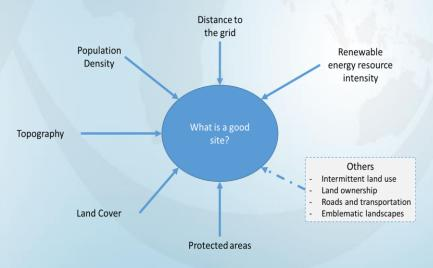
Site prospection – Level 2





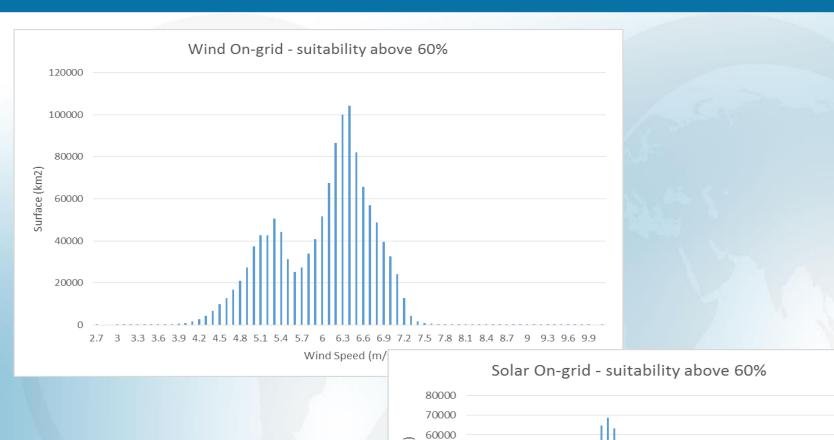






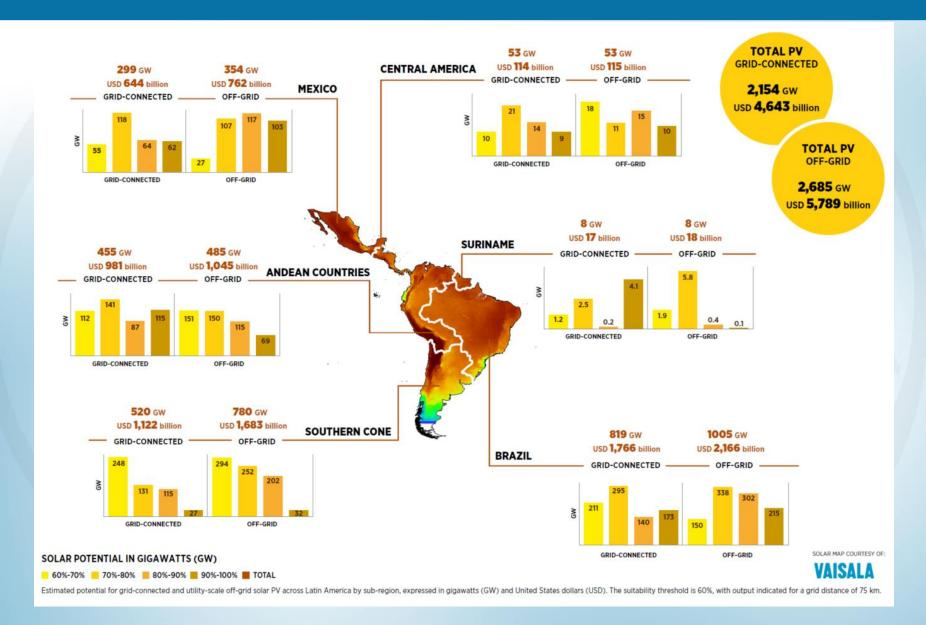
Derivative output: Technical potentials





Technical potentials

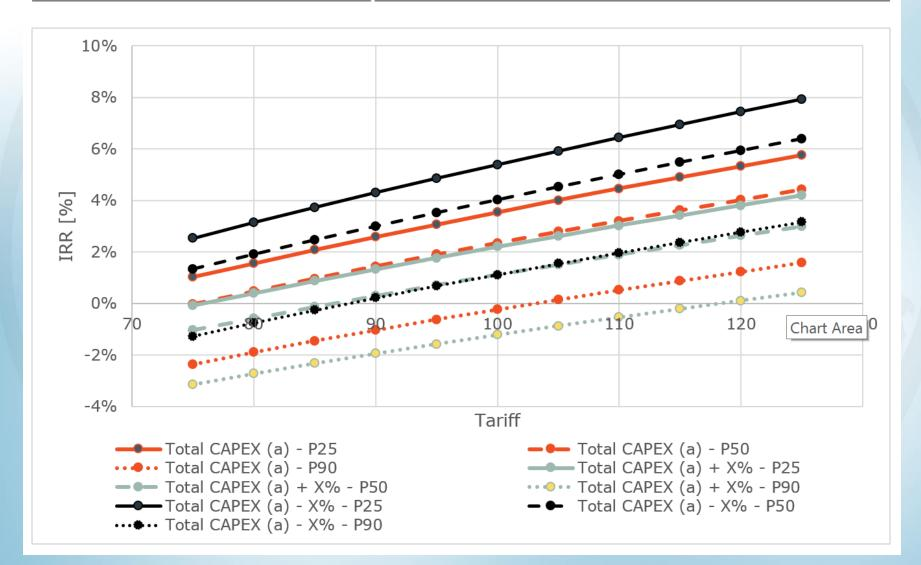




Site prospection – Level 3



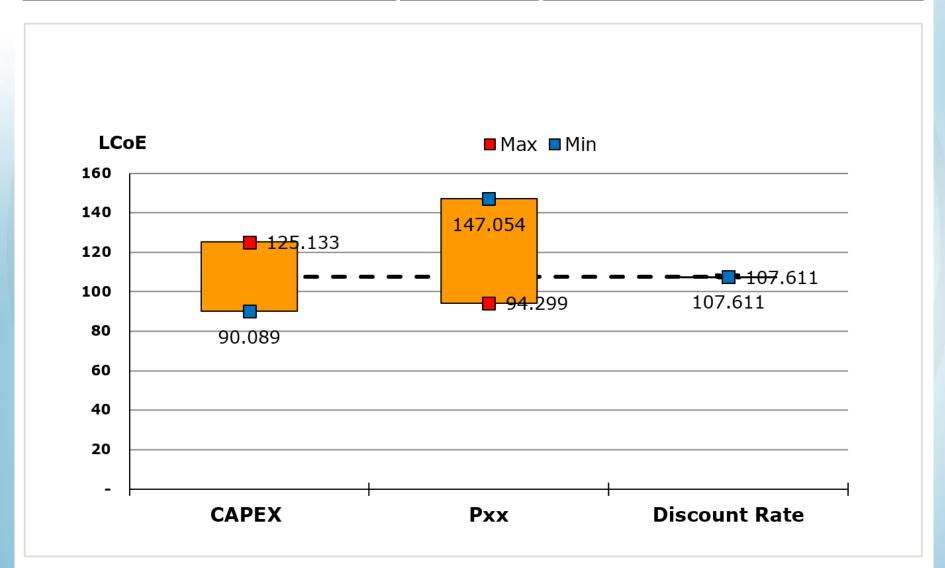
Effect of Tarrif on IRR - Comparison of all scenarios



Site prospection – Level 3



LCoE - Base scenario results represented by dashed line



Integrated service chain



